
## Information

Homestead Complex OR-UPF-240311 8/17/2024

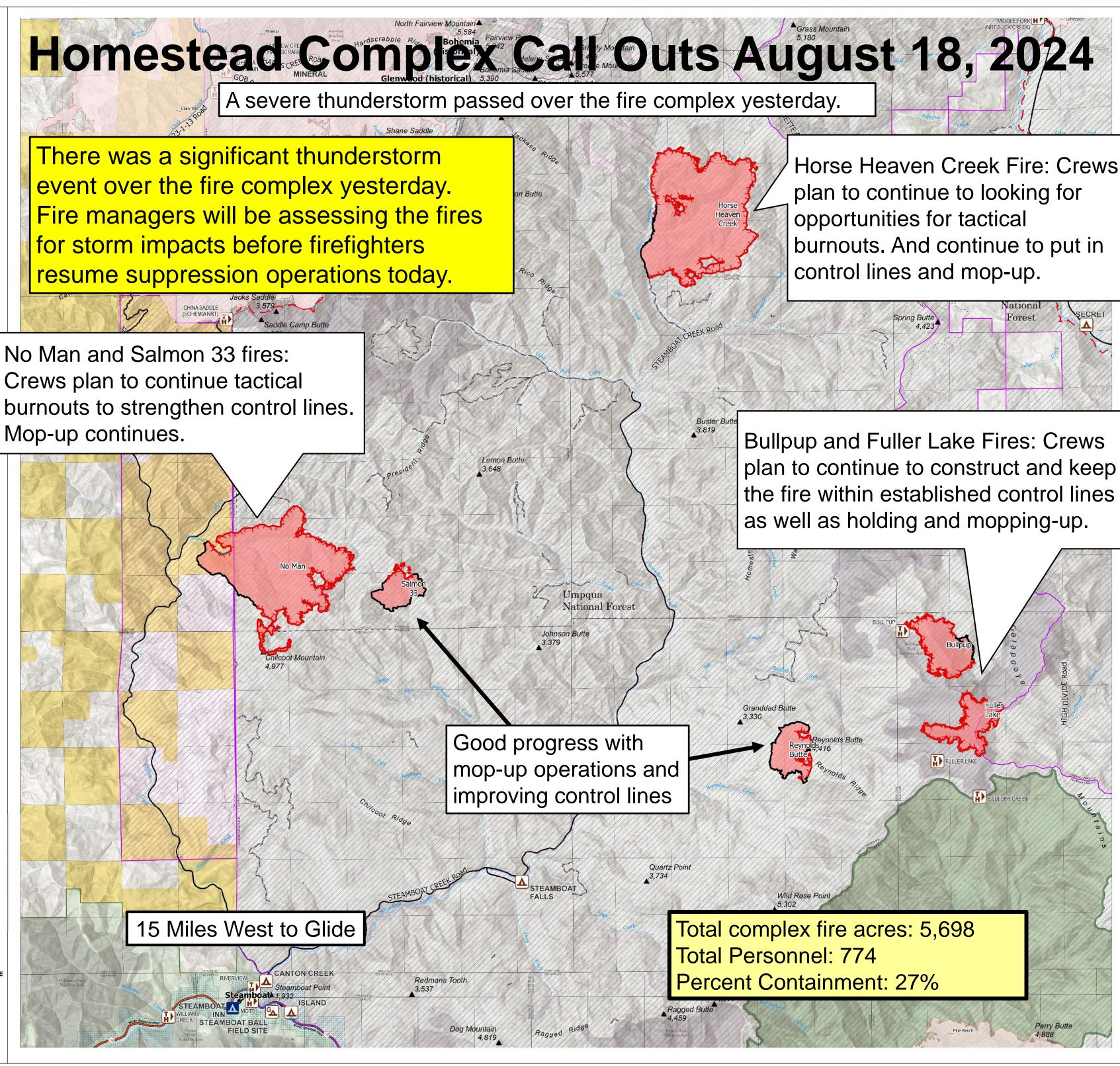
5657 acres at 08/16/2024 2131 PDT

- Contained
- Uncontained
- Wildfire Daily Fire Perimeter Adjacent Incidents
- Wildfire Daily Fire Perimeter Homestead Complex
- Secondary Highway
- —Road, Paved
- -- Road, Dirt/Gravel
- USFS Roadless Areas
- FS Wilderness Boundary
- Forest Service Land
- Bureau of Land Management Lands
- National Designated Trail
- BLM Closure Area
- □ Forest Service Closure Area





1:33,570 | NW8 | 8/17/2024 0645 IR Flight North American 1983 Datum. LatLong Grid

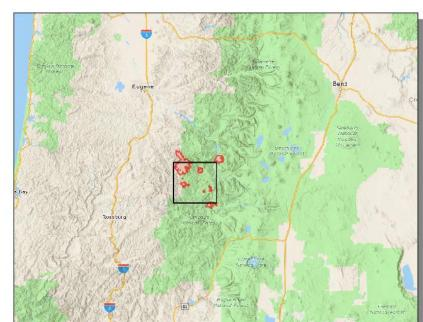


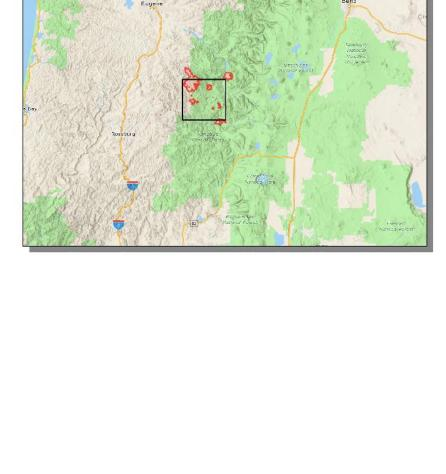
understorm event over /. Fire managers will be rm impacts before ession operations.

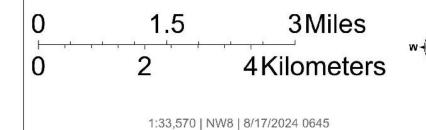
mplex )311

5657 acres at 08/16/2024 2131 PDT

- Contained Uncontained Wildfire Daily Fire Perimeter - Adjacent Incidents Wildfire Daily Fire Perimeter - Homestead Complex
- Secondary Highway -Road, Paved
- Road, Dirt/Gravel **USFS** Roadless Areas
- FS Wilderness Boundary Forest Service Land
- Bureau of Land Management Lands National Designated Trail
- BLM Closure Area
- Forest Service Closure Area







North American 1983 Datum. LatLong Grid

